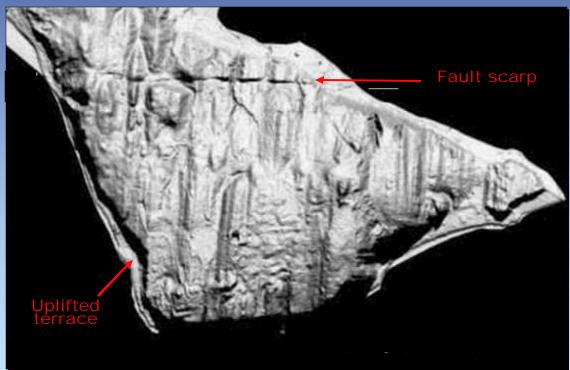
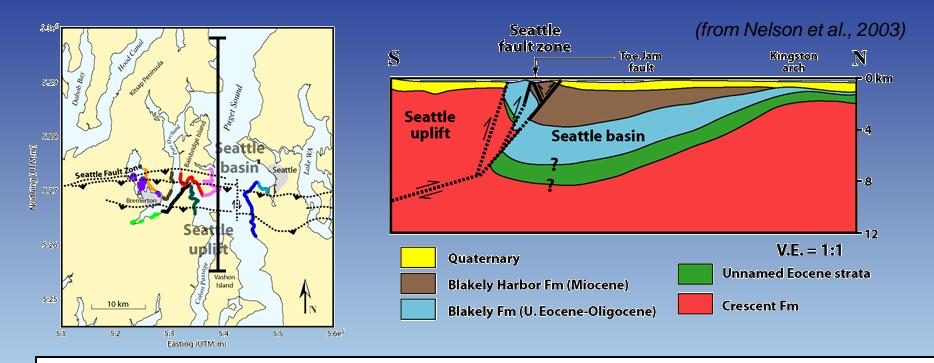
M_w = 7.2-7.4 estimated for A.D. 900 Seattle fault earthquake by modeling marine terrace uplift



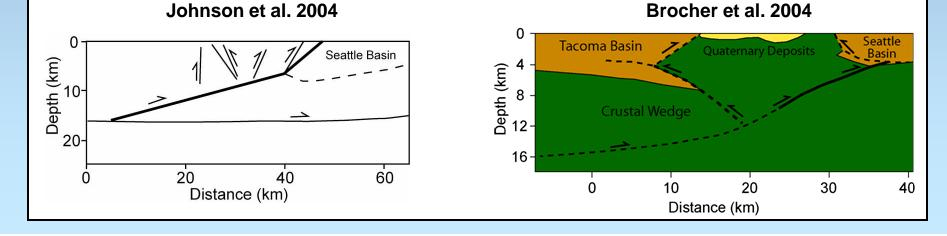


Jordan Muller NASA Goddard Space Flight Center USGS PacNW Hazards Workshop March 28- 29, 2006

The Seattle Fault System At Depth



Alternative Fault Models Interpreted from Seismic Reflection and Refraction Data

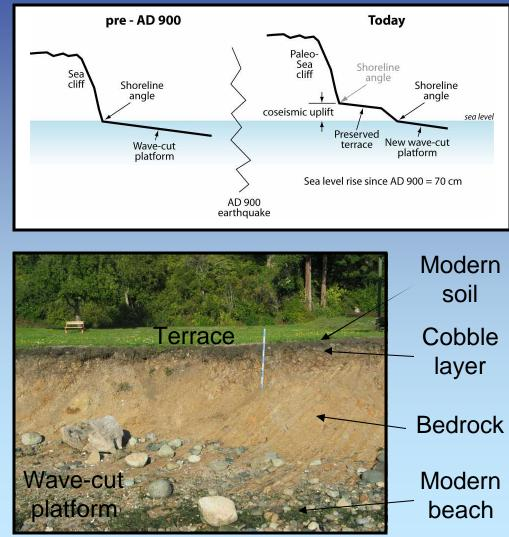


Coseismic

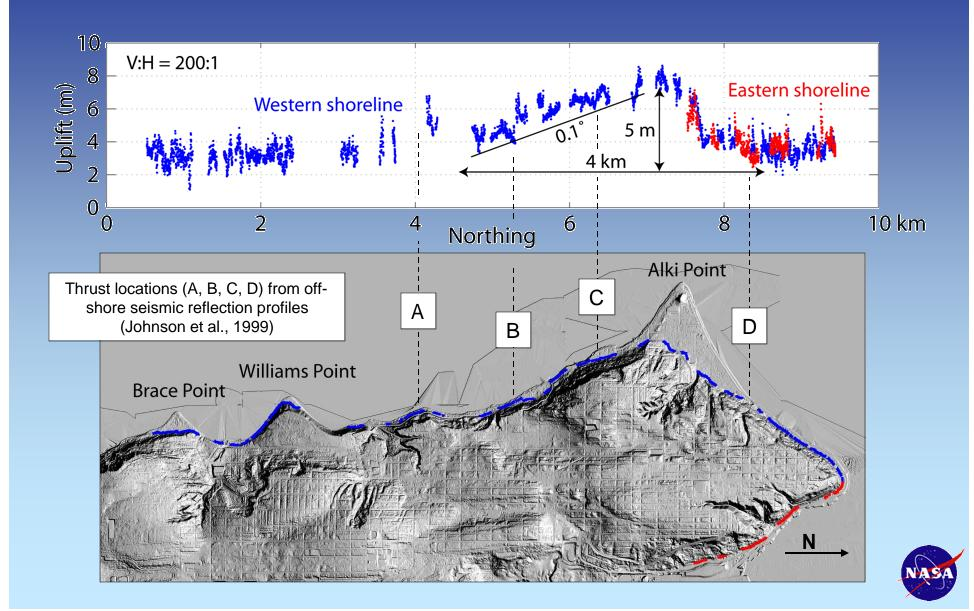
Shoreline

Uplift

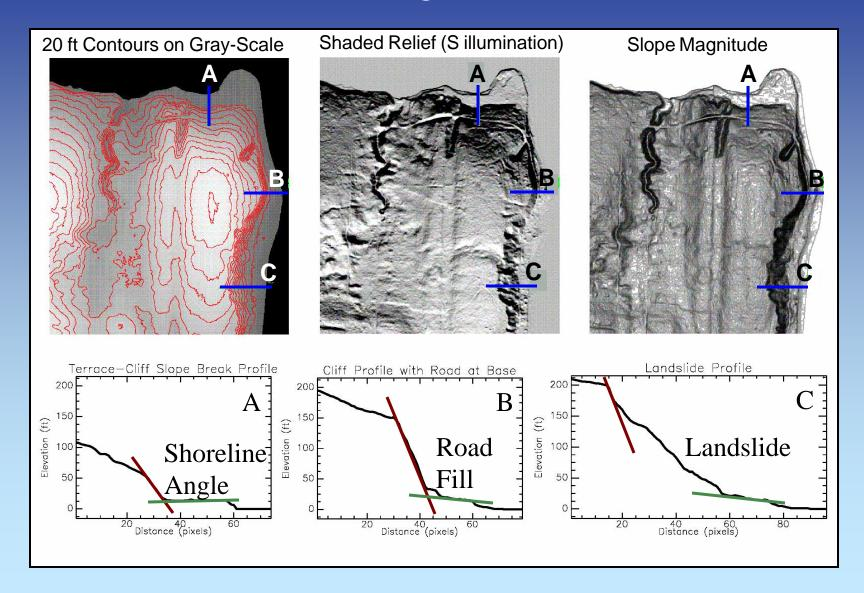




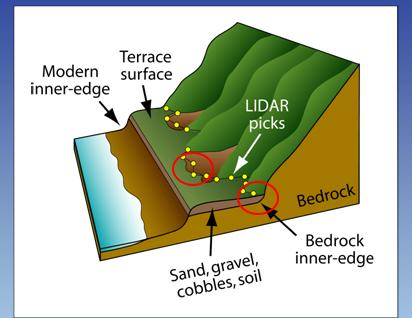
Mapping the Terrace Inner-Edge

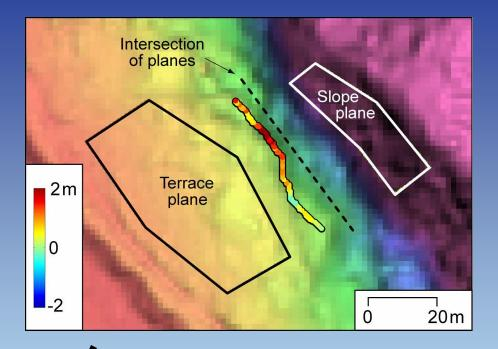


Identification of Preserved Shoreline Angles

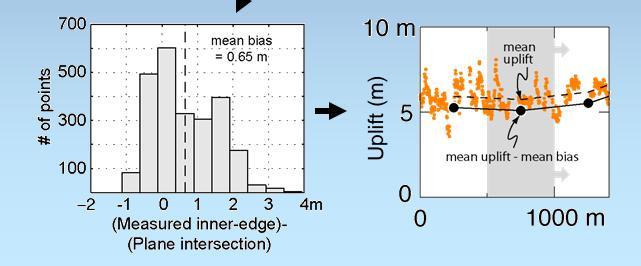


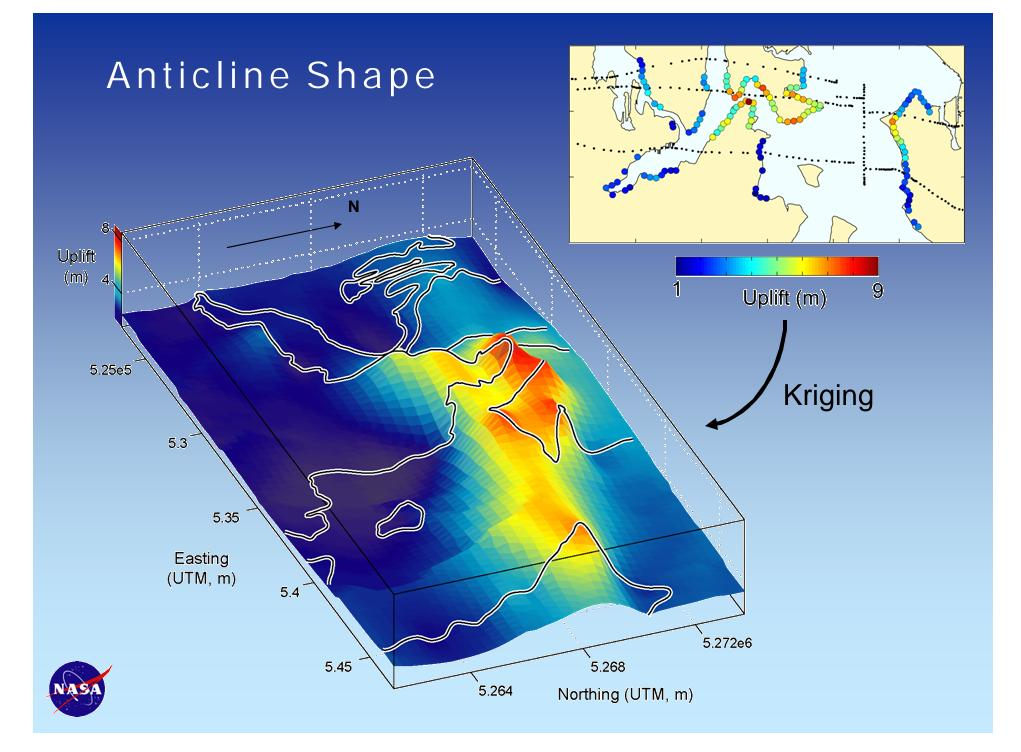
Error in LIDAR Terrace Elevations



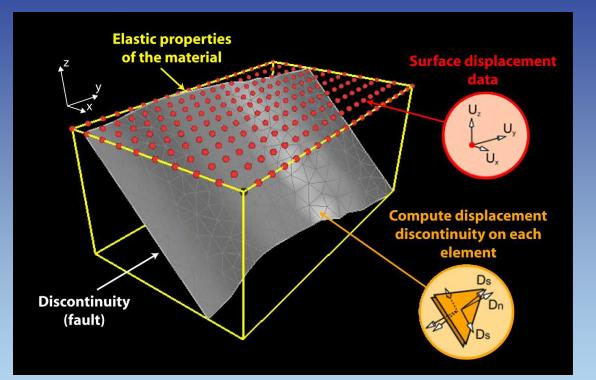


Analysis of 2439 measurements: Mean bias = +65 cm Std dev = 90 cm

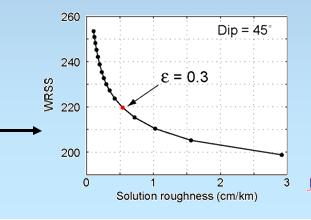




Slip Inversion with Angular Dislocations



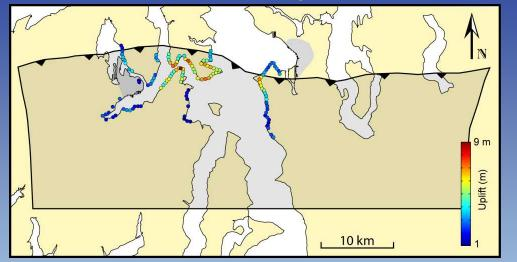
- Given surface displacements, we solve for fault slip using a weighted damped least squares approach
- Minimizes data misfit and roughness of the slip distribution
- Solution is implemented in Poly3Dinv (Maerten, et al., in press)



Trade-off curve suggests that ε = 0.3 balances data-fitting with smoothing

Inverted Slip and Modeled Uplift

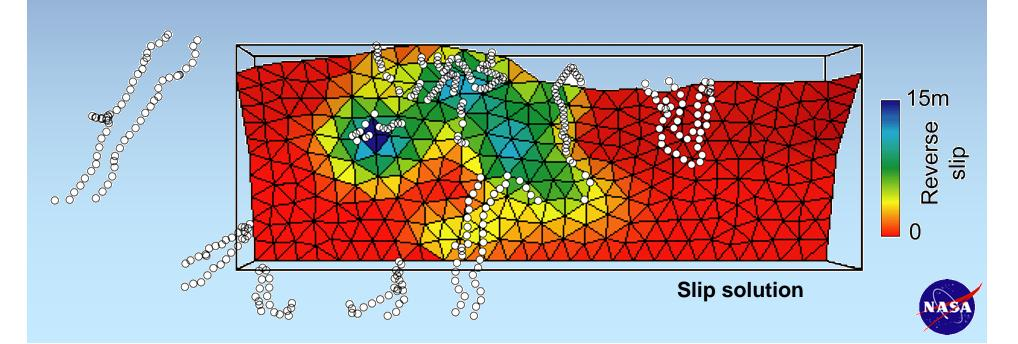
Model set-up



Characteristics of slip solution:

$$M_{w} = 7.27$$

Rupture area = 900 km² Rupture length = 30 km Rupture width = 30 km Rupture depth = 10 km



Model Comparison

Fault cross- section model	Fault area (km2)	# of elements	RMS error (m)	Roughness (cm/km2)	Mw
30 deg. dip	540	328	0.74	0.60	7.33
45 deg. dip	540	324	0.83	0.70	7.27
Johnson frontal fault	570	332	0.71	0.76	7.30
Johnson middle fault	530	309	1.72	1.85	7.35
Brocher fault	540	328	0.58	0.69	7.41
Preferred solution	1596	525	0.64	0.34	7.27

Regardless of differences in subsurface fault geometry...

A.D. 900 event approximately $M_w = 7.2-7.4$



Conclusions

- 1) LIDAR mapping reveals fault scarps and regional deformation associated with the Seattle fault
- 2) A.D. 900 Seattle fault earthquake uplifted a marine terrace up to 8 m in a doubly-plunging anticline
- 3) Slip inversion modeling gives earthquake magnitude of $M_w = 7.2-7.4$
- 4) Larger magnitude is possible since terraces do not record uplift <1 m
- 5) Stress triggering between Seattle and Tacoma faults not a likely cause of coincident rupture

